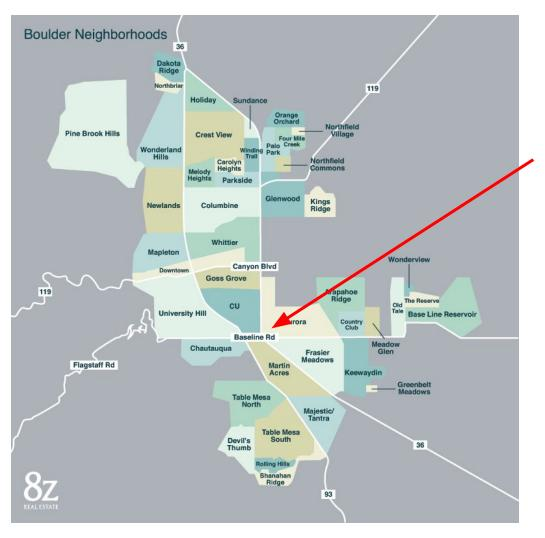
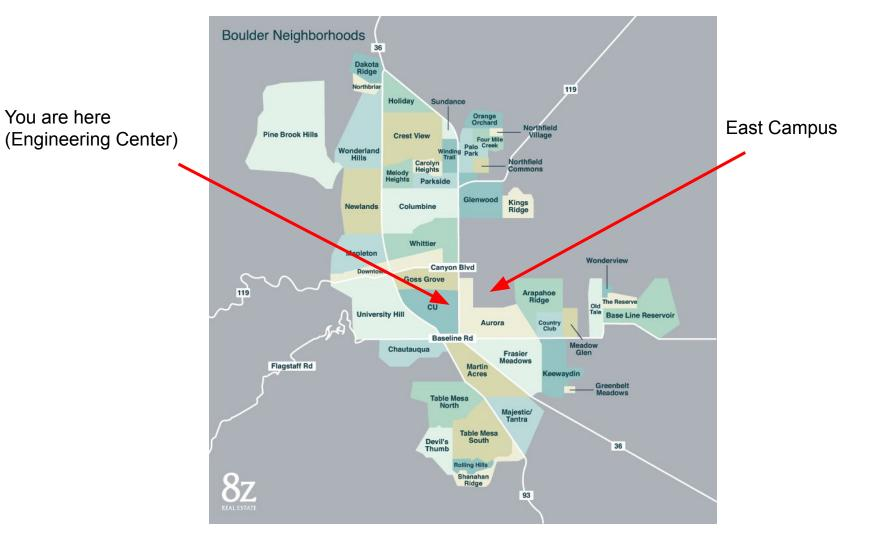
Life in Boulder

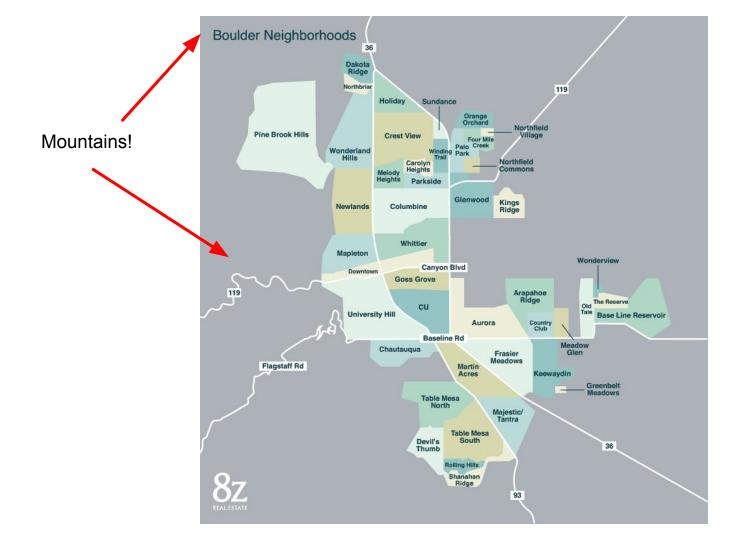
Originally developed Feb. 2020 for admissions open house weekend

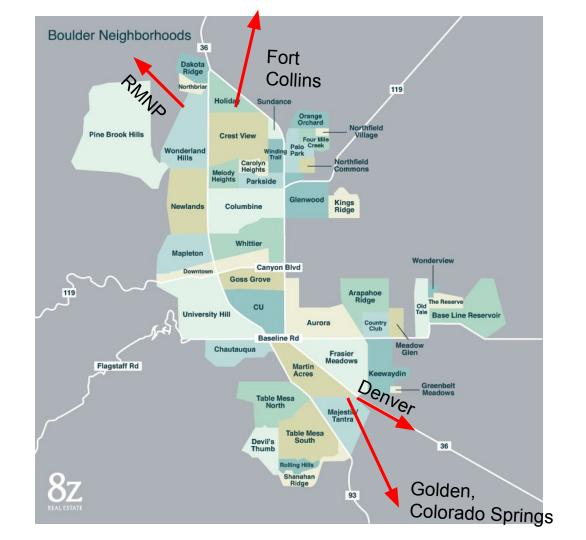
What is Boulder Like?

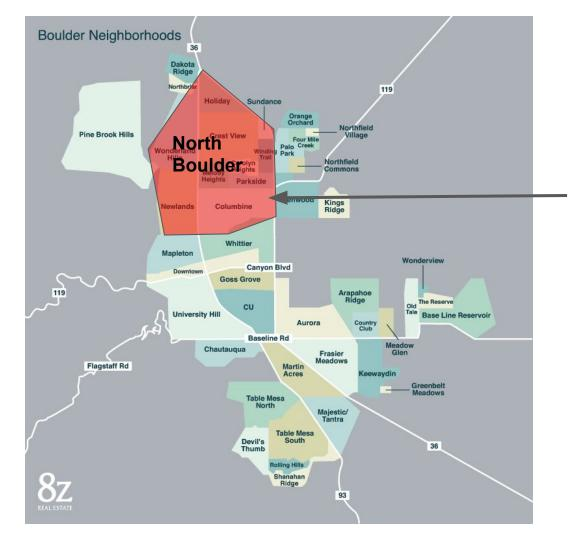


Your hotel

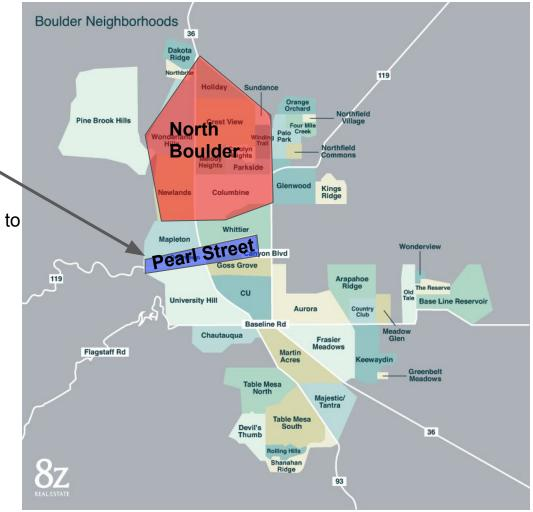






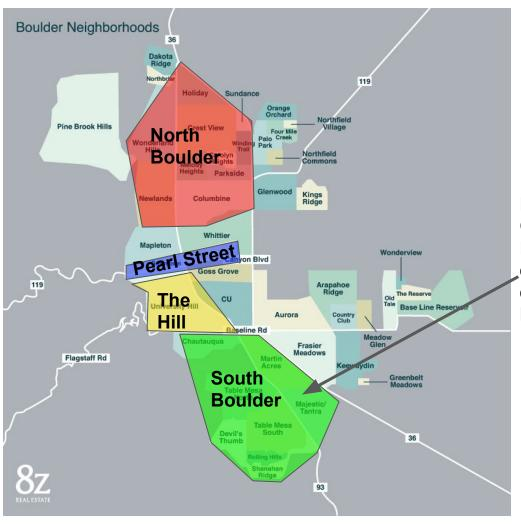


More residential, away from the university feel Arts and parks Downtown
Nice bars and
restaurants
Historic buildings
Shopping
Probably can't afford to
live here

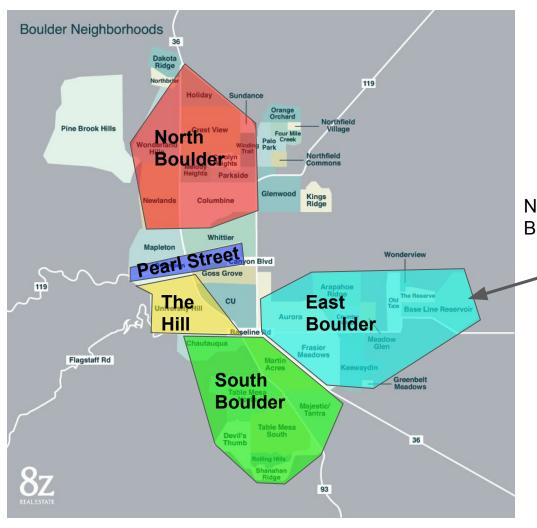


Boulder Neighborhoods 36 Northbrid Sundance Orange Orchard **UNDERGRADS** Northfield Village North Grest View Pine Brook Hills Four Mile Palo Creek Park Avoid living here Boulder olyn Northfield Fun restaurants Commons Heights Parkside Glenwood Kings Ridge Columbine Mapleton Pearl Street 119 The Reserve The CU Old Tale Base Line Reservoir Aurora Country Hill seline Rd Meadow Glen Chautaugua Frasier Meadows Flagstaff Rd Martin Acres Greenbelt Meadows Table Mesa North Majestic/ Tantra **Table Mesa** South Devil's Thumb Rolling Hills Shanahan Ridge 93

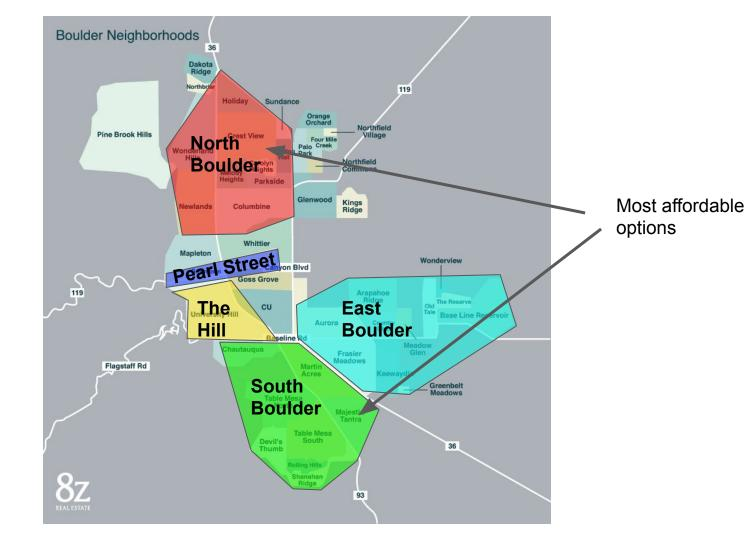
Undergrads live here too!



Residential
Close to Chautauqua
Easy to get out of town
or to the serious
outdoors
National labs



Newly developing Breweries, gyms



Local attractions

- 300+ miles of trails
- 45,000 acres of open space
- Boulder County Farmers Market
- Coffee shops and breweries galore
- Celestial Seasonings tea factory
- 29th street mall
- Bolder Boulder annual 10k run
- Theater, music, art even more in Denver!

Getting Around

or: do I need a car?

Transportation Options

- Campus parking pass \$220/semester
- B-cycle free for students!
- eGo car share pay as you go
- RTD pass cost now covered by the Graduate School!
- CU has several dedicated bus routes
- Bike-friendly routes throughout town

Mountains!

- Rocky Mountain National Park
- Skiing
 - Eldora 35 minute drive, NB bus route
 - Within 2 hours A-Basin, Breckenridge, Copper Mountain, Keystone, Loveland, Vail, Winter Park
- Local hikes Chautauqua, Mt. Sanitas

Denver

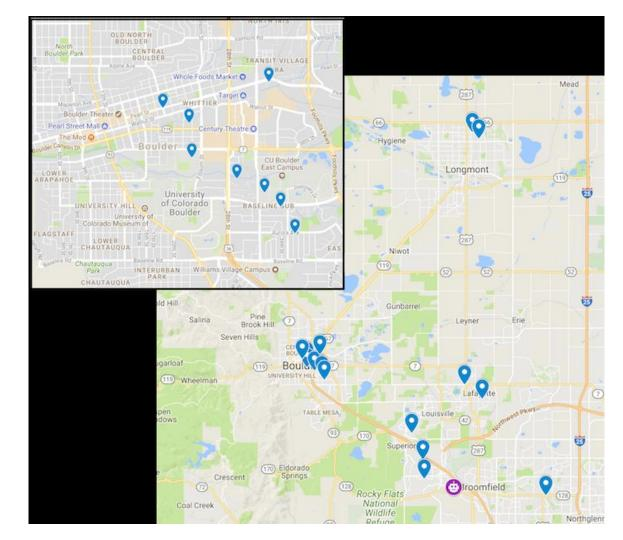
- For when you are craving the big-city feel
- State Capitol building and tours
- 16th street mall
- Museums and Botanical Gardens
- Sports teams: Broncos, Rockies, Nuggets. Frequently student tickets
- FFx routes go from Boulder to Denver (45 minutes)
 - Stops along the major suburbs on the way
 - $x \in \{1, 2, 3, 4, 5, 6\}$ have same general route, different start/end points
- 35-40 minute drive

Airport

- AB1/AB2 routes go straight from Boulder to DIA
- A-line train goes from downtown Denver to DIA
- Covered by RTD pass!
 - ~1h15 trip for the whole line
- 30-45 minute drive

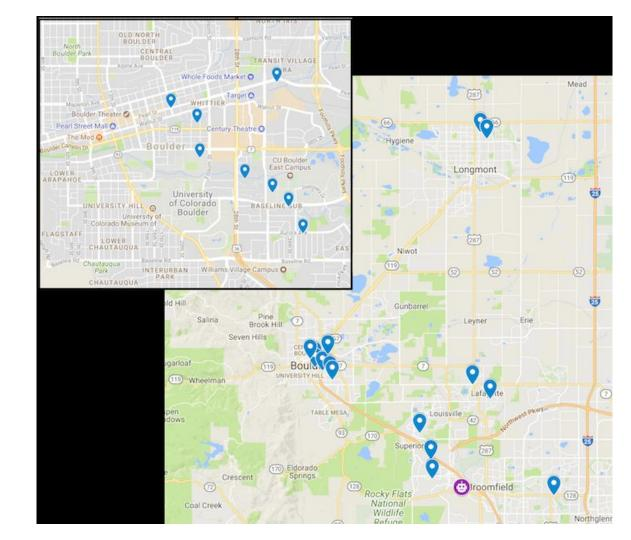
Where to live?

Current Students Live here



Current Students Live here

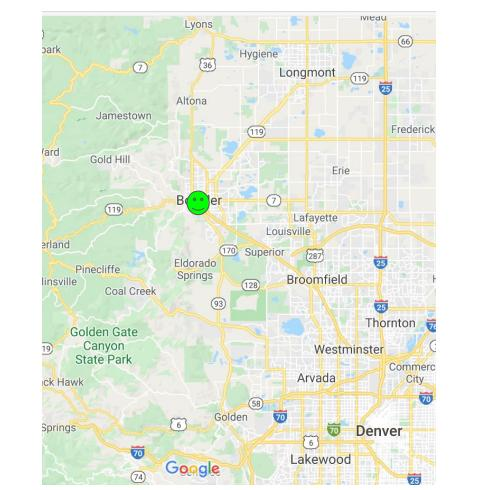
- Living near campus is more expensive
- North/South Boulder are more reasonable
- Suburbs give you more bang for your buck!
- Check out Ralphie's List for roommates and listings

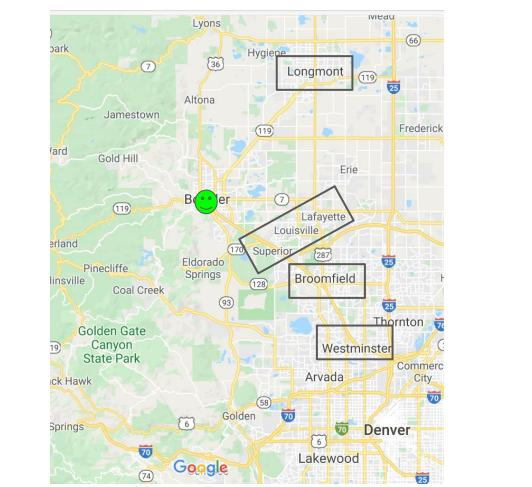


Graduate and Family Housing

- 6 communities open for grad students and their families
- Close to campus and bus lines
- Get on the list early!
- Studio 3 bedroom units
- https://www.colorado.edu/living/housing/graduate-and-family-housing

Boulder Suburbs





Longmont

Northeast of Boulder

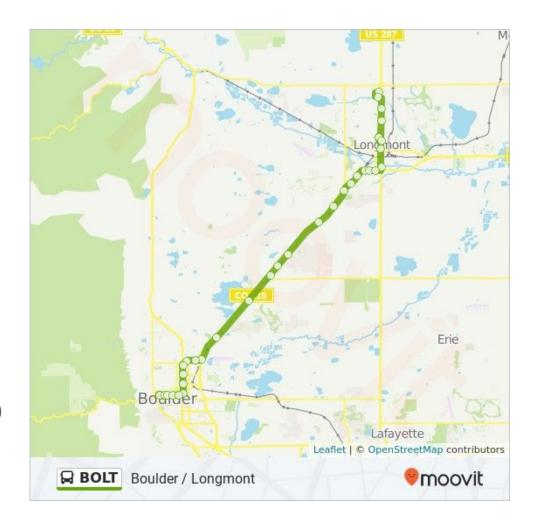
Diagonal Hwy for about 12 miles

South Longmont: 15-25 minutes

North Longmont: 30-40 minutes

Bus line: BOLT

(~1 hr 10 minutes end to end)



Gunbarrel/Niwot

Northeast of Boulder

Diagonal Hwy for about 3-7 miles

Estimated bike: 45 minutes

Bus lines: BOLT, 205

BOLT: ~15 minutes on bus, more

walking

205: ~20 minutes on bus



Lafayette/Louisville

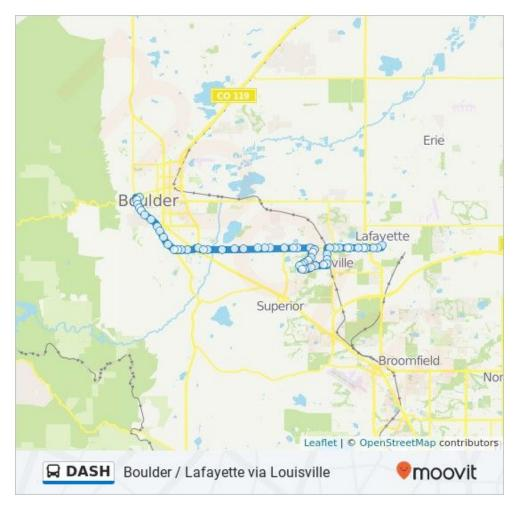
East of Boulder

Arapahoe Ave for about ~8 miles

Bus lines: DASH, JUMP

~25 minutes on bus to Lafayette

P&R (in Louisville)



Broomfield/Superior

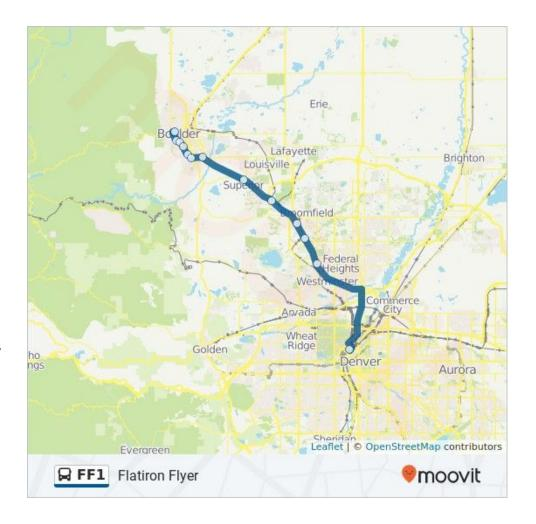
Southeast of Boulder

US-36 for about 6-15 miles

Bus lines: FFx

~15-30 minutes on bus

FFx will also take you to Denver



Westminster/Arvada

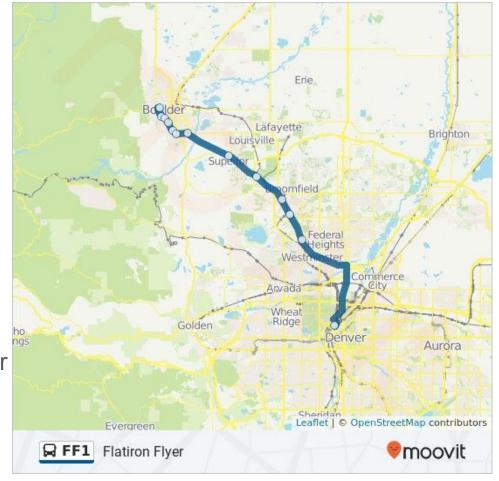
Southeast of Boulder, but closer to Denver.

US-36 for about 15-17 miles

Bus lines: FFx (particularly 1)

~30 minutes on bus

FFx will also take you to Denver



Golden

South of Boulder

Broadway Ave for about ~16 miles

25-30 minute drive without traffic

Bus line: GS

~1 hour bus ride

